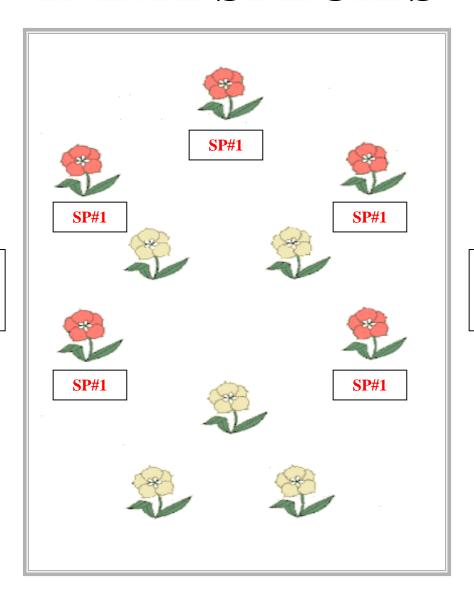



GEOGRAPHIC AREA




GEOGRAPHIC AREA





GEOGRAPHIC AREA

IDEAL SPECIES




GEOGRAPHIC AREA

GEOGRAPHIC AREA





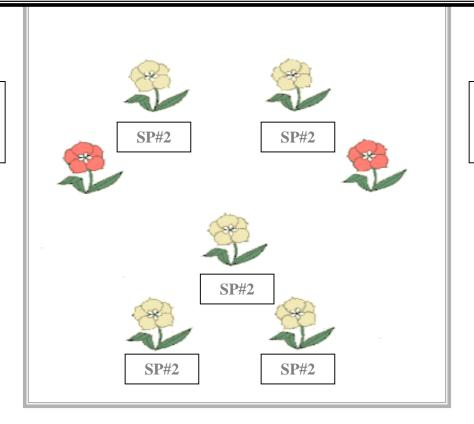


GEOGRAPHIC AREA



MORPHOLOGICALLY DISTINCT

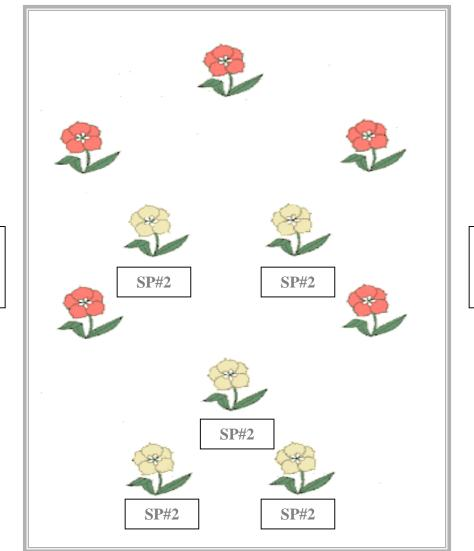
GEOGRAPHIC AREA



GEOGRAPHIC AREA

20

IDEAL SPECIES

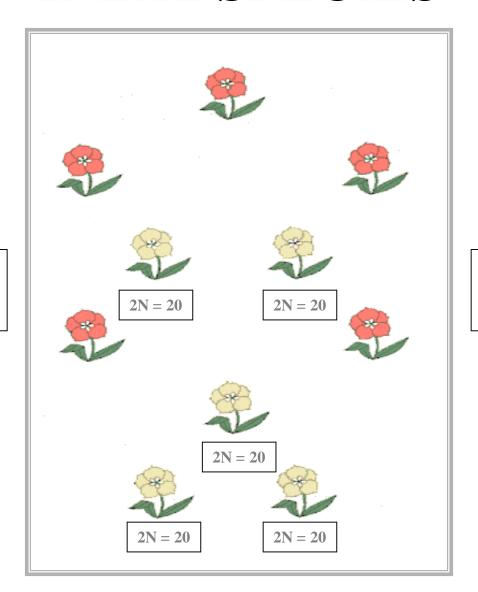


GEOGRAPHIC AREA

GEOGRAPHIC AREA



GEOGRAPHIC AREA

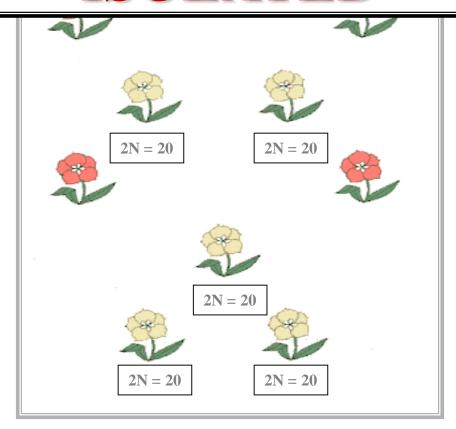


GEOGRAPHIC AREA



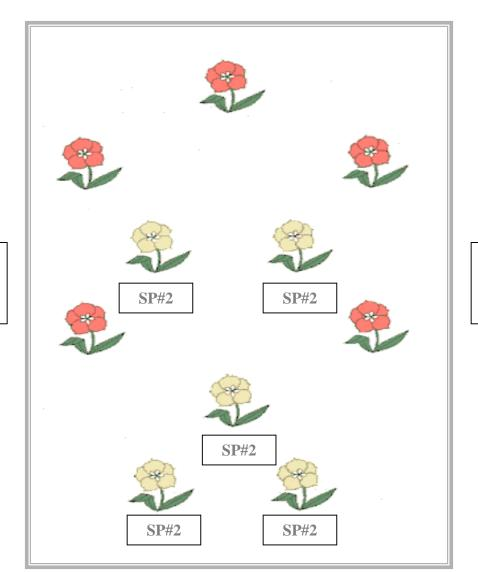
REPRODUCTIVELY ISOLATED

GEOGRAPHIC AREA



GEOGRAPHIC AREA





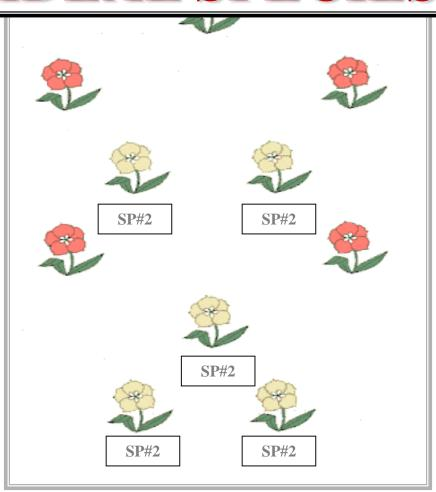
GEOGRAPHIC AREA

GEOGRAPHIC AREA



IDEAL SPECIES

GEOGRAPHIC AREA



GEOGRAPHIC AREA





NON-IDEAL SPECIES

NON-IDEAL SPECIES TYPES

NON-IDEAL SPECIES TYPES

HYBRID-SWARM SPECIES

NON-IDEAL SPECIES TYPES

NON-IDEAL SPECIES TYPES

HYBRID-SWARM SPECIES CRYPTIC SPECIES

NON-IDEAL SPECIES TYPES

NON-IDEAL SPECIES HYBRID-SWARM SPECIES

NON-IDEAL **SPECIES** HYBRID-SWARM SPECIES

SYMPATRIC POPULATIONS

HYBRID-SWARM SPECIES

+

HYBRID-SWARM SPECIES

SYMPATRIC POPULATIONS

MORPHOLOGICALLY DISTINCT

HYBRID-SWARM SPECIES

٨

HYBRID-SWARM SPECIES

SYMPATRIC POPULATIONS

MORPHOLOGICALLY DISTINCT

BUT REPRODUCTIVELY VIABLE

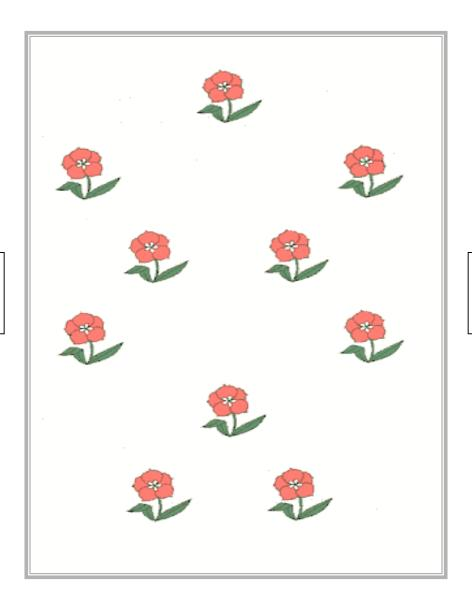
HYBRID-SWARM SPECIES



NON-IDEAL SPECIES HYBRID-SWARM SPECIES: APPLIED



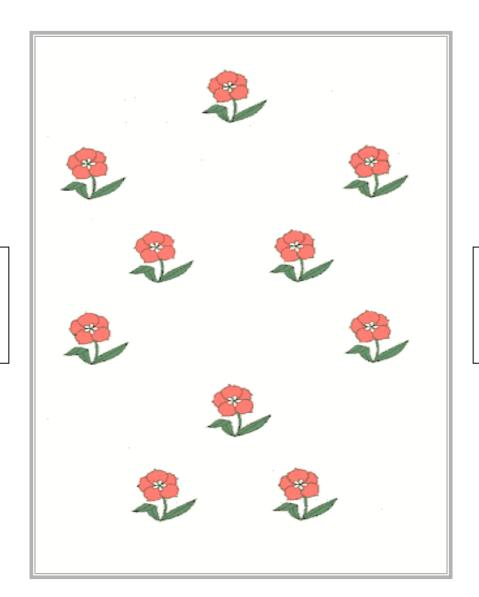
GEOGRAPHIC AREA



GEOGRAPHIC AREA




SAME GEOGRAPHIC AREA




SAME GEOGRAPHIC AREA






SYMPATRIC POPULATION
















GEOLOGIC BARRIER ARISES

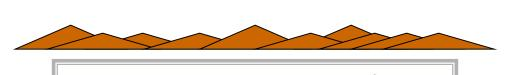










MOUNTAIN RANGE



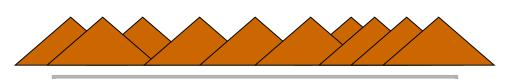
MOUNTAIN RANGE








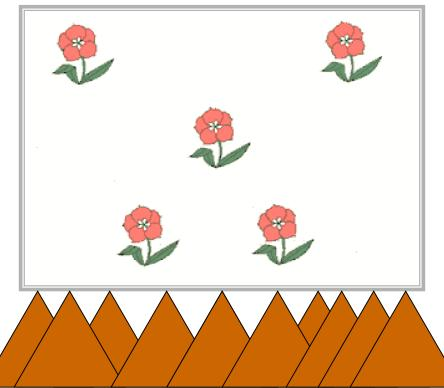
TIME










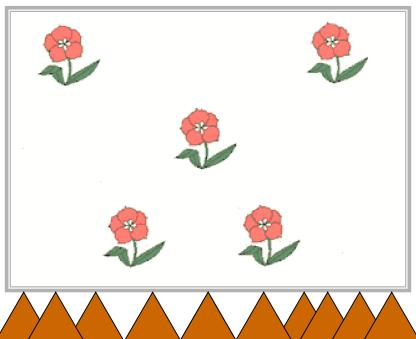


TIME

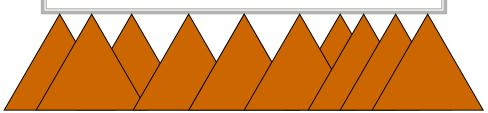










MOUNTAIN RANGE



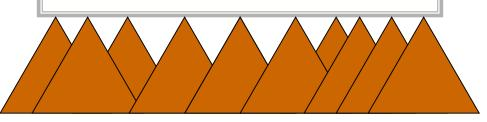
MOUNTAIN RANGE








MOUNTAIN RANGE

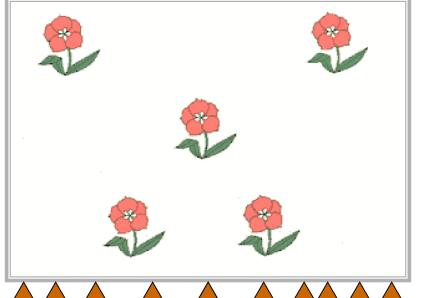


MOUNTAIN RANGE



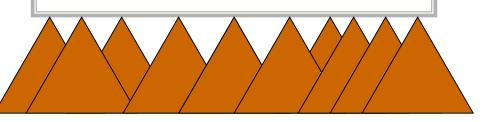







DIFFERENT GEOGRAPHIC AREA


MOUNTAIN RANGE




MOUNTAIN RANGE




DIFFERENT GEOGRAPHIC AREA



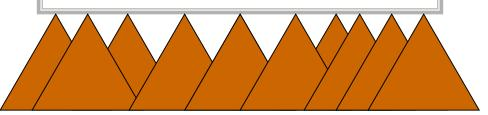
ALLOPATRIC POPULATIONS









MOUNTAIN RANGE




MOUNTAIN RANGE



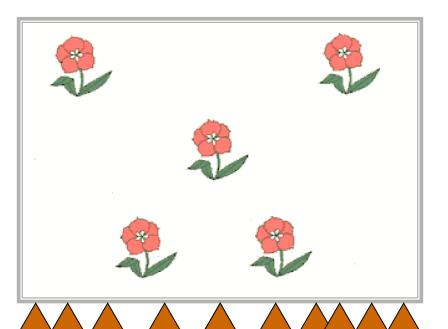


GEOGRAPHICALLY ISOLATED













TIME

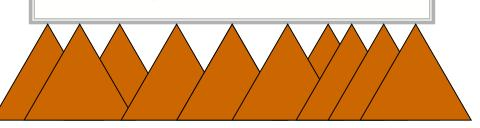





UNDERGOES
SEPARATE
MUTATIONS
&
SELECTION

 \mathbf{T}

MOUNTAIN RANGE




MOUNTAIN RANGE

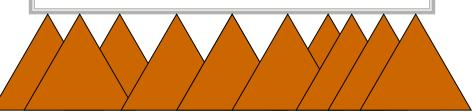


SOUTHERN POPULATION UNDERGOES
SEPARATE
MUTATIONS
&
SELECTION







TIME













EVOLVE MORPHOLOGICAL CHANGES







MOUNTAIN RANGE

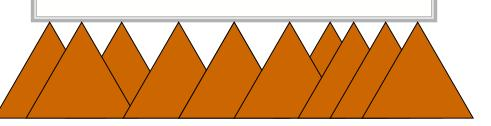


MOUNTAIN RANGE






MOUNTAIN RANGE



MOUNTAIN RANGE

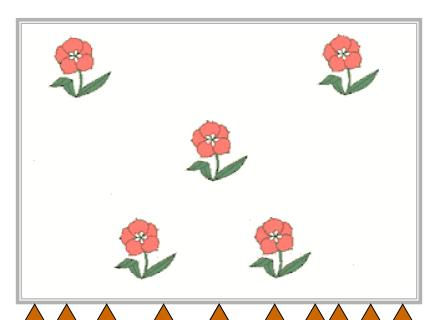


SOUTHERN
POPULATION
EVOLVES
BLUE
FLOWERS




ALLOPATRIC SPECIATION !!!NOTE: CHANGES!!! **ALLOPATRIC** SPECIATION








TIME

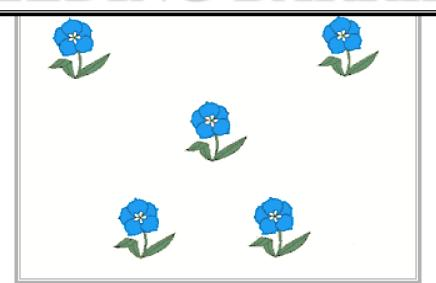









DO NOT EVOLVE BREEDING BARRIERS










DO NOT EVOLVE **BREEDING BARRIERS**




SOUTHERN



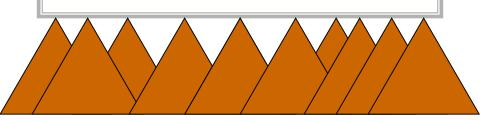
POPULATION








TIME








T

NORTHERN POPULATION



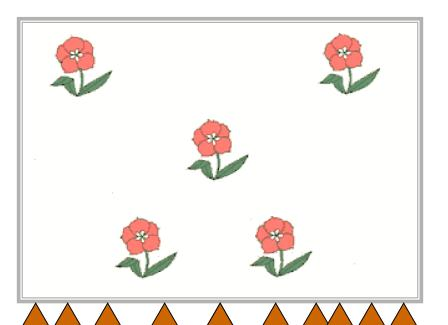
POPULATIONS REMAIN REPRODUCTIVELY VIABLE

















TIME



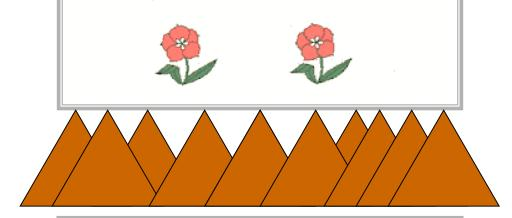


GEOLOGIC BARRIER REMOVED







MOUNTAIN RANGE ERODES

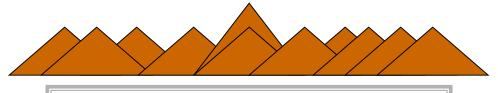


MOUNTAIN RANGE ERODES







MOUNTAIN RANGE ERODES



MOUNTAIN RANGE ERODES










MOUNTAIN RANGE ERODES

MOUNTAIN RANGE ERODES






MOUNTAIN RANGE ERODES MOUNTAIN RANGE ERODES



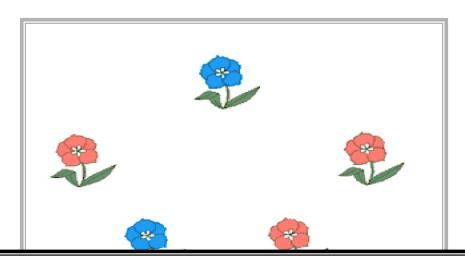


SAME GEOGRAPHIC AREA




SAME GEOGRAPHIC AREA







SYMPATRIC DISTRIBUTION








POPULATIONS REPRODUCTIVELY VIABLE OR NON-VIABLE?













POPULATIONS REPRODUCTIVELY VIABLE






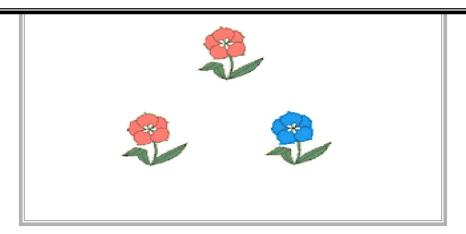






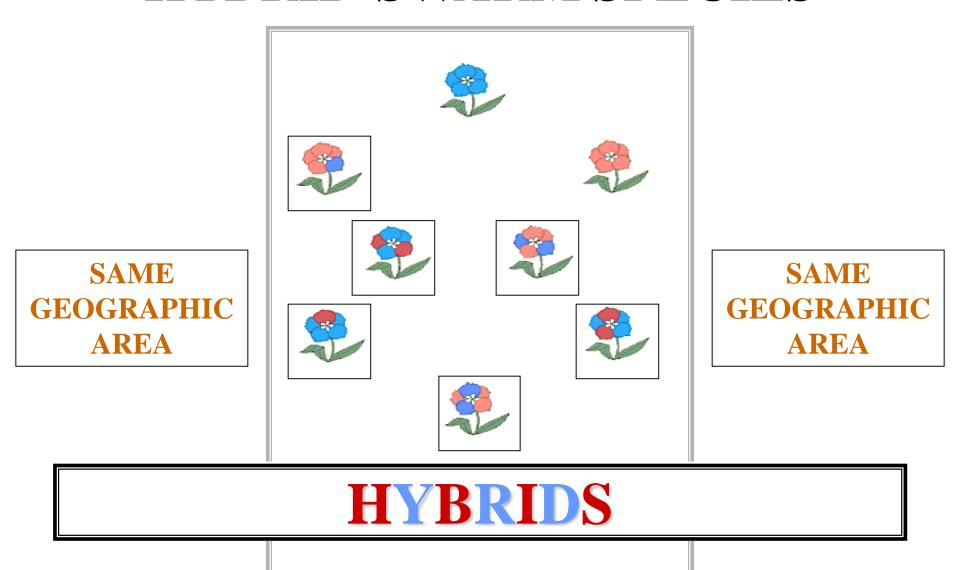


SYMPATRIC POPULATIONS HYBRIDIZE



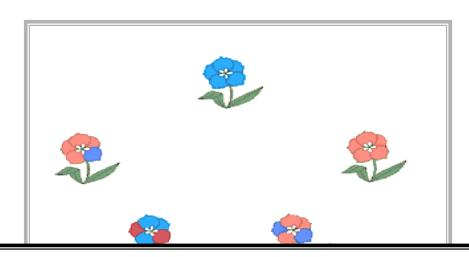
٨

HYBRID-SWARM SPECIES







HYBRID-SWARM SPECIES OUTCOME




SYMPATRIC POPULATIONS










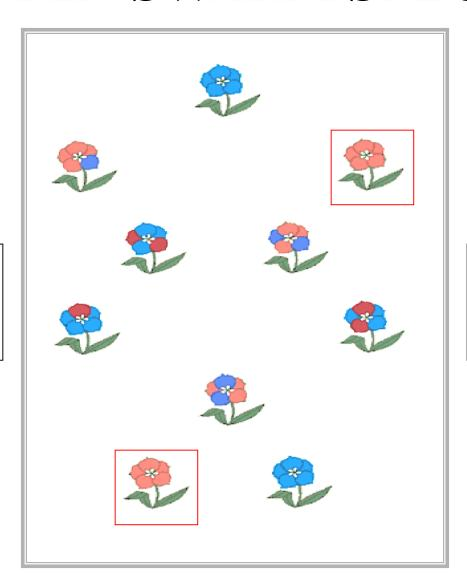


MORPHOLOGICALLY DISTINCT





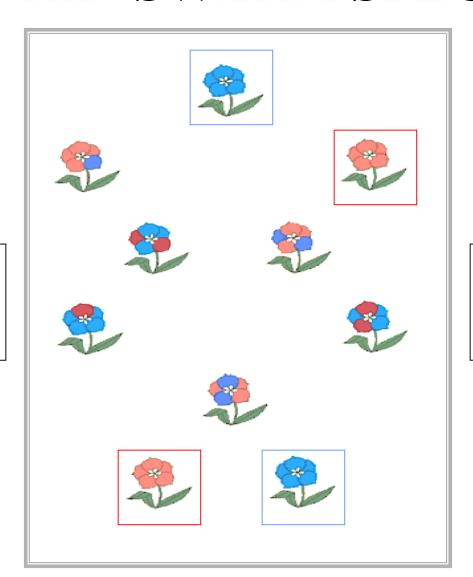
SAME GEOGRAPHIC AREA



SAME GEOGRAPHIC AREA

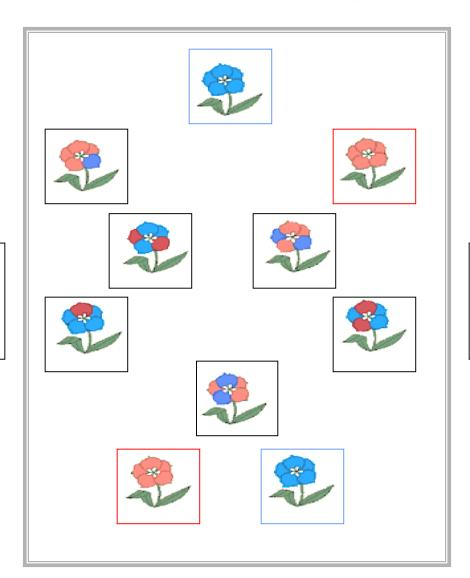


SAME GEOGRAPHIC AREA



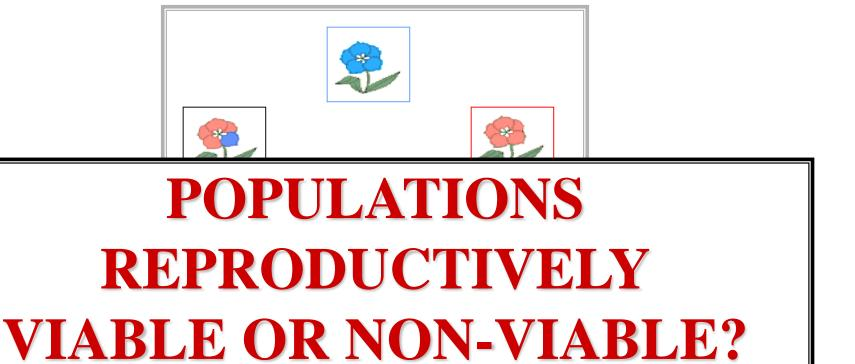
SAME GEOGRAPHIC AREA

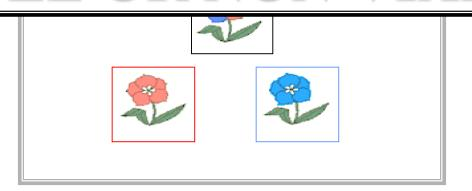
SAME GEOGRAPHIC AREA

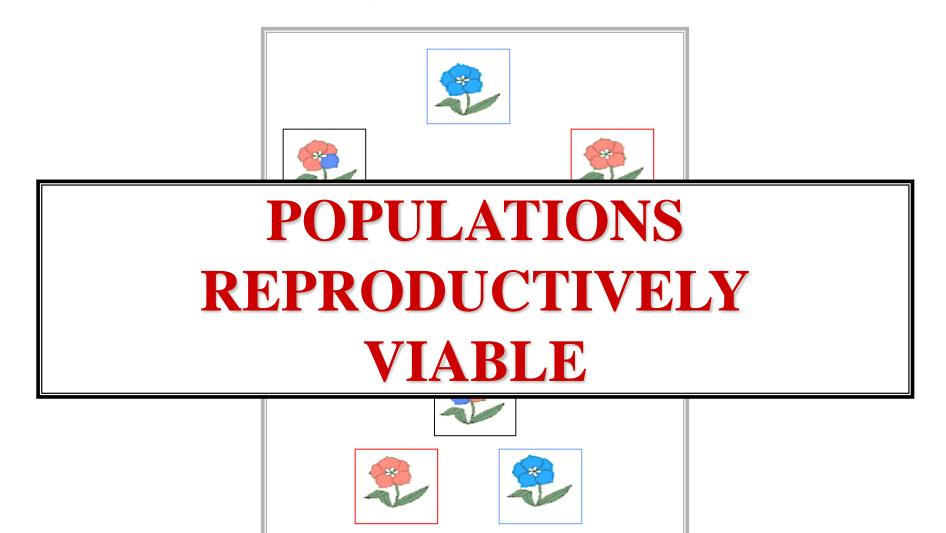


SAME GEOGRAPHIC AREA



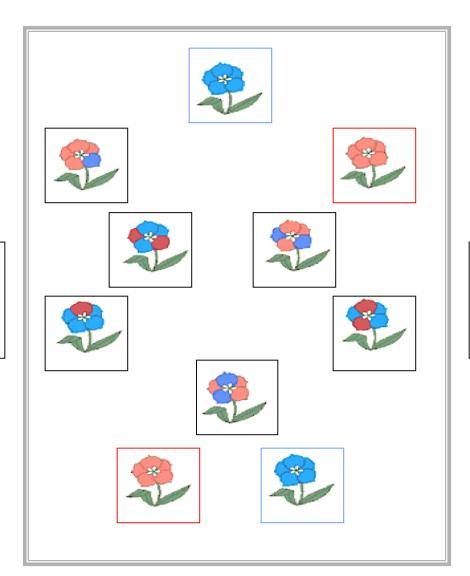




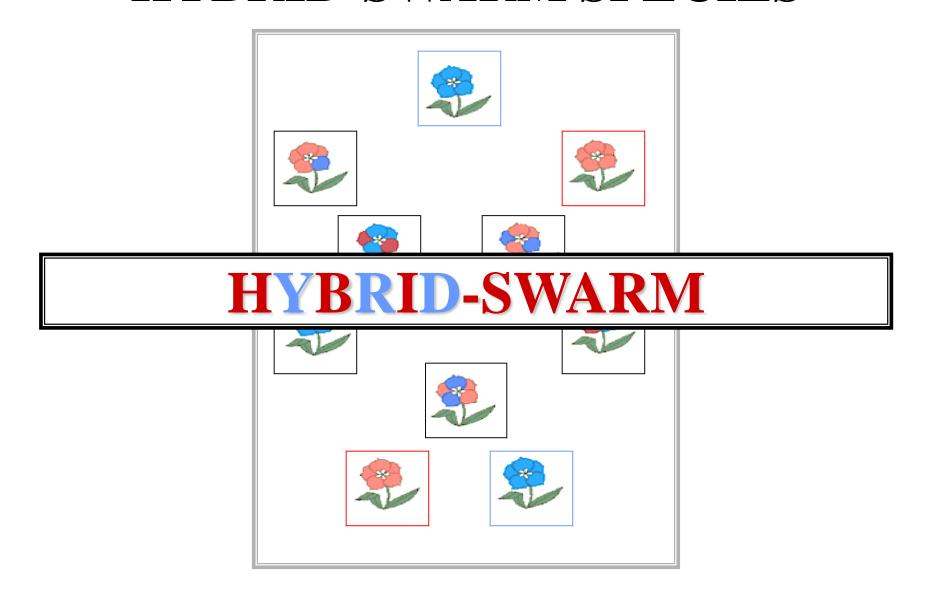




SAME GEOGRAPHIC AREA



SAME GEOGRAPHIC AREA



HYBRID-SWARM TAXONOMIC QUESTIONS



QUESTION

HOW MANY SPECIES SHOULD BE RECOGNIZED? QUESTION

^

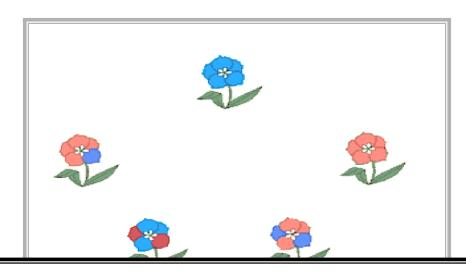
B

ANSWER DEPENDS ()N BOTANIST ANSWER




BIOLOGICAL SPECIES CONCEPT



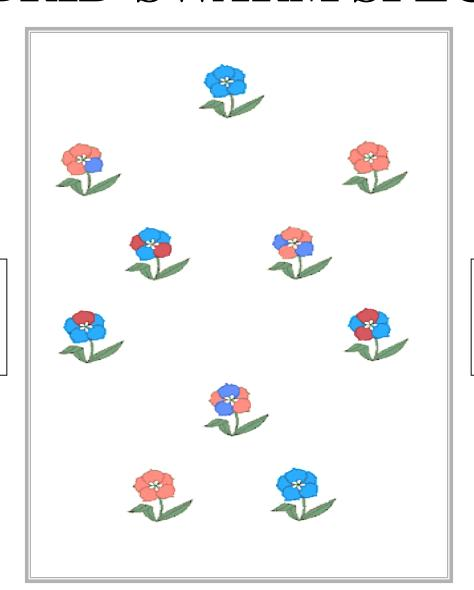


ABILITY TO INTERBREED





SAME GEOGRAPHIC AREA




SAME GEOGRAPHIC AREA

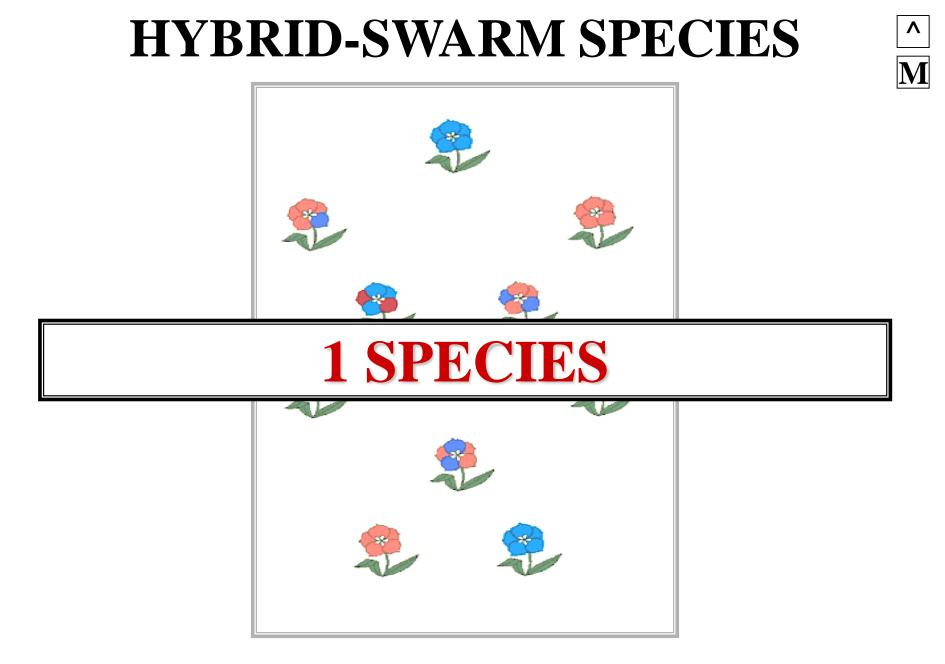


QUESTION

HOW MANY SPECIES SHOULD BE RECOGNIZED? QUESTION



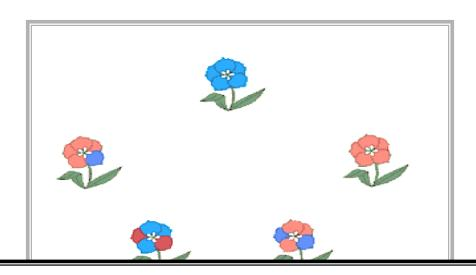







MORPHOLOGICAL SPECIES CONCEPT






STRUCTURALLY SIMILAR






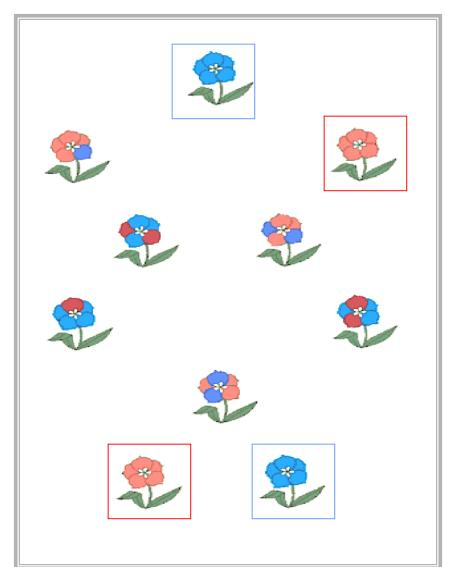





SAME GEOGRAPHIC AREA

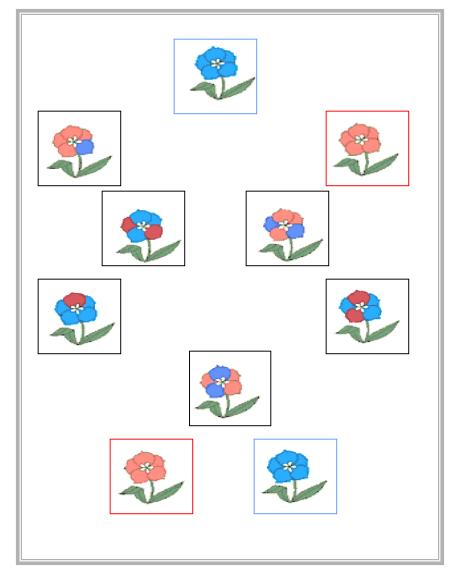






SAME GEOGRAPHIC AREA





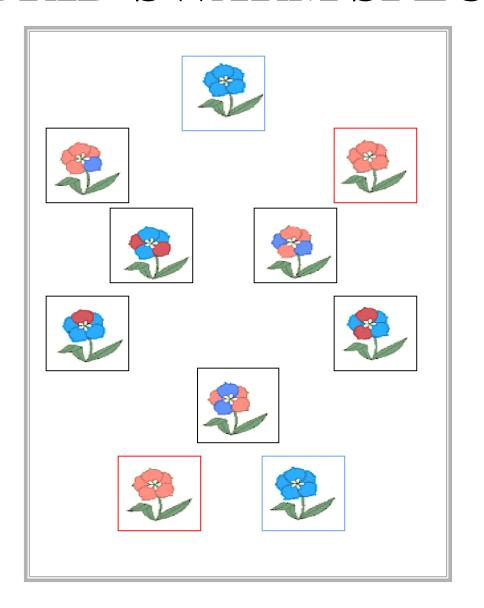
SAME GEOGRAPHIC AREA



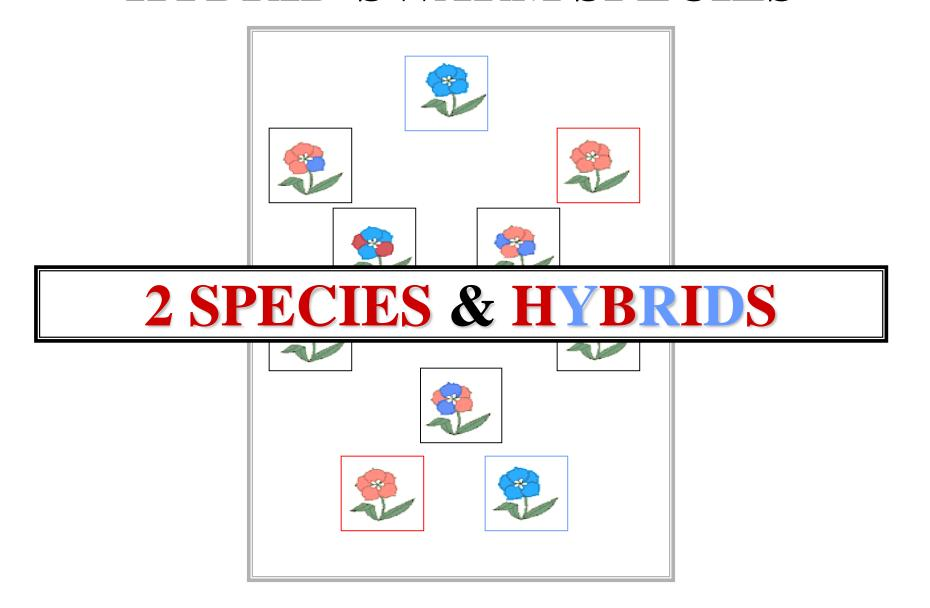
QUESTION

HOW MANY SPECIES SHOULD BE RECOGNIZED? QUESTION





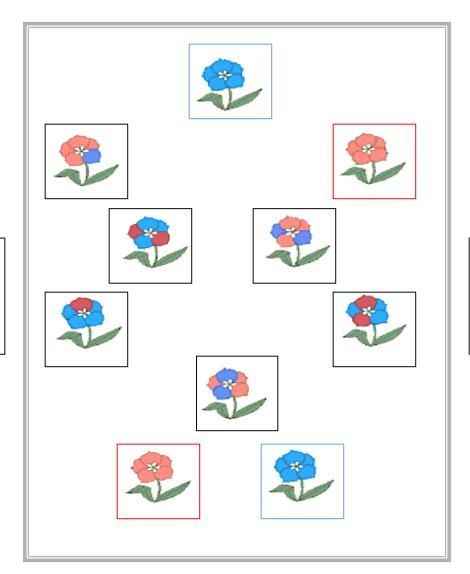




QUESTION WHICH SPECIES CONCEPT IS MORE PRACTICAL? **QUESTION**



SAME GEOGRAPHIC AREA

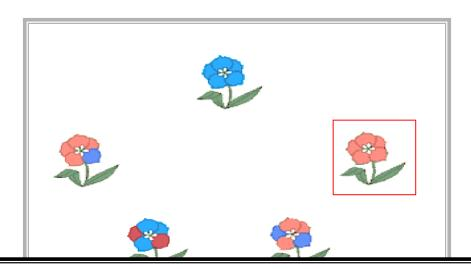


SAME GEOGRAPHIC AREA

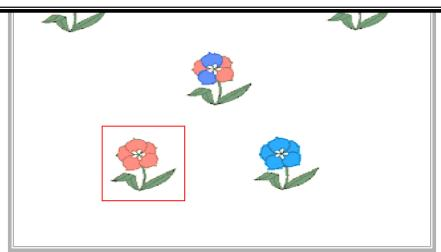


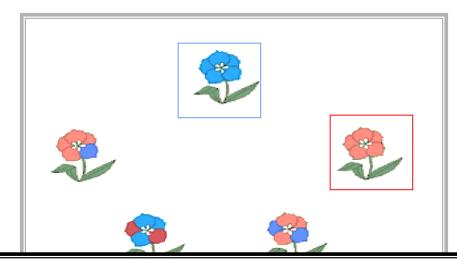
ANSWER

MORPHOLOGICAL SPECIES CONCEPT ANSWER

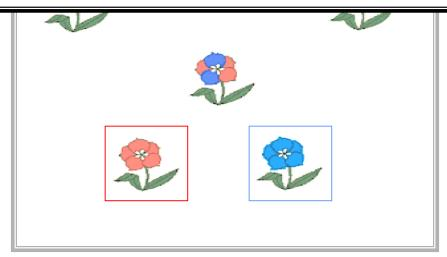


RED FLOWERED SPECIES

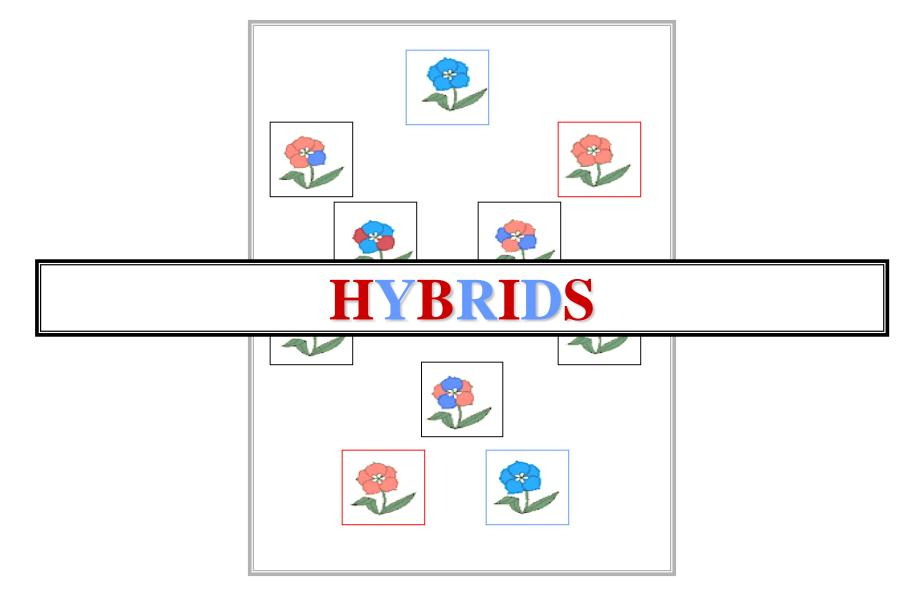




BLUE FLOWER SPECIES









NON-IDEAL SPECIES CRYPTIC SPECIES

NON-IDEAL SPECIES CRYPTIC SPECIES

CRYPTIC SPECIES

SYMPATRIC POPULATIONS

CRYPTIC SPECIES

CRYPTIC SPECIES

SYMPATRIC POPULATIONS

MORPHOLOGICALLY IDENTICAL

CRYPTIC SPECIES